

TSXV: LIFT | OTCQX: LIFFF | FRA: WS0

www.li-ft.com June 2025

Forward Looking Statements



Statements contained in this presentation that are not current or historical factual statements may constitute "forward-looking information" within the meaning of applicable securities laws. The forward-looking information reflects current expectations regarding future results, performance or achievements and speaks only as of the date of this presentation. When used in this presentation, forward-looking information can be identified by such words as "may", "will", "expect", "believe", "plan", "project", "anticipate", "intend", "estimate" and other similar terminology. Such forward-looking information involves known and unknown risks, uncertainties and other factors that may cause the actual results, performance or achievements of the Company to be materially different from any future results, performance or achievements expressed in or implied by such information.

Such risks, uncertainties and other factors include, but are not limited in any manner to: risks inherent in exploration activities; volatility and sensitivity to market prices of the Company's primary metals; volatility and sensitivity to capital market fluctuations; the impact of exploration competition; the ability to raise funds through financings; the interpretation of drilling results and other geological data: imprecision in historical estimates; risks related to mineral resource figures being estimates based on interpretations and assumptions which may result in less mineral production under actual conditions than is currently anticipated; environmental and safety risks including increased regulatory burdens; unexpected geological conditions; changes in government regulations and policies, including trade laws and policies; demand for the Company's primary metals; failure to obtain necessary permits and approvals from government authorities; weather and other natural phenomena; and other exploration, development, operating, financial market and regulatory risks. The foregoing list of factors is not exhaustive. Although management of the Company believes that the assumptions underlying and the expectations reflected in the forward-looking information are reasonable, significant risks and uncertainties are involved in such information. Management can give no assurances that its assumptions, estimates and expectations will prove to have been correct. Forward-looking information should not be read as guarantees of future performance or results and will not necessarily be accurate indications of whether or not or the times at or by which such performance or results will be achieved. Many factors that are beyond the Company's control could cause actual results to differ materially from the results discussed in the forward-looking statements. When considering forward-looking information in this presentation, prospective investors should ensure that the preceding information, the risk factors and the other contents of this presentation are all carefully considered. Except as expressly required by law, the Company does not assume any obligation to update or revise forward-looking information, or to publicly release the results of any revisions to forwardlooking information to reflect new events, assumptions or circumstances.

This presentation is being provided for information purposes only and does not constitute or form part of, and should not be construed as, an offer or invitation to sell or any solicitation of any offer to purchase or subscribe for any securities of Li-FT Power Ltd. (the "Company") in Canada, the United States or any other jurisdiction. Trading in the securities of the Company should be considered highly speculative. This presentation is not, and in no circumstances is it to be construed as, a prospectus, offering memorandum, an advertisement, or a public offering of securities. No securities regulatory authority or similar authority has reviewed or in any way passed upon the document or the merits of any securities of the Company and any representation to the contrary is an offence. The information contained in this presentation is a summary description of the Company prepared by the Company and there is no representation or warranty by the Company or any other party as to the accuracy or completeness of the information set forth herein and no recipient will be able to rely on any representations or warranties contained in this presentation. Except as otherwise stated, information included in this presentation is given as of the date hereof. The delivery of this presentation shall not imply that the information herein is correct as of any date after the date hereof. Readers should not construe anything in this presentation as investment, legal or tax advice. Each recipient should consult its own investment, legal, tax and other advisers regarding the financial, legal, tax, and other aspects of the Company, including whether it is legally permitted to purchase any securities from the Company under applicable laws. All dollar amounts referenced herein, unless otherwise indicated, are expressed in Canadian dollars.

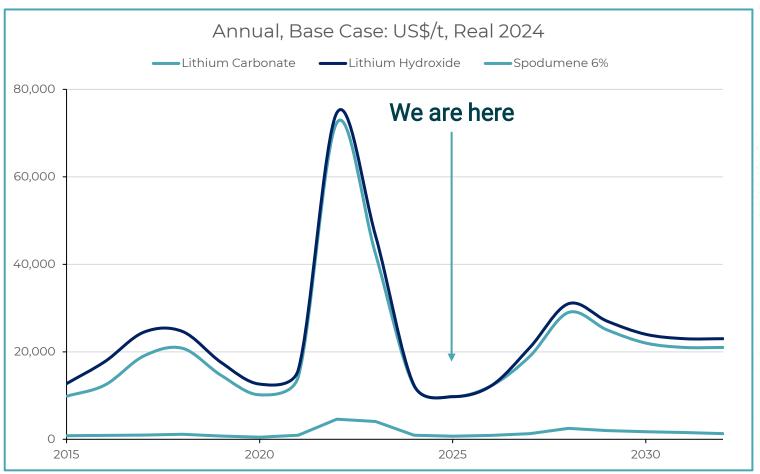
CAUITIONARY NOTE REGARDING TECHNICAL DISCLOSURE

The technical and scientific information in this presentation, related to Company projects in Quebec, Canada has been reviewed and approved by Don Cummings, P. Geo., OGX Member 2183, who is a Qualified Person for the Company under the definitions established by National Instrument 43-101 ("NI 43-101").


The technical and scientific information in this presentation, related to Company projects in Northwest Territories, Canada, has been reviewed and approved by Ron Voordouw, Ph.D., P.Geo., Partner, Director Geoscience, Equity Exploration Consultants Ltd., and a Qualified Person as defined by National Instrument 43-101 Standards of Disclosure for Mineral Projects (NI 43-101) and member in good standing with the Northwest Territories and Nunavut Association of Professional Engineers and Geoscientists (NAPEG) (Geologist Registration number: L5245).

Lithium Market

10-year price performance







Source: Bloomberg and U.S. Global Inves

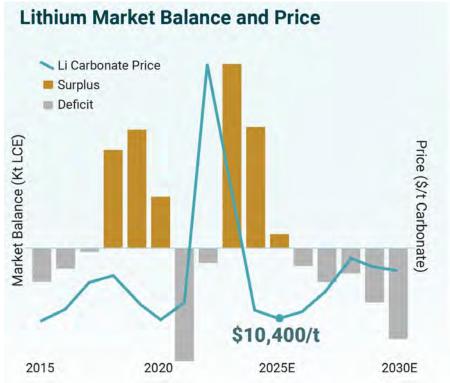
Supply-Demand Forecasts

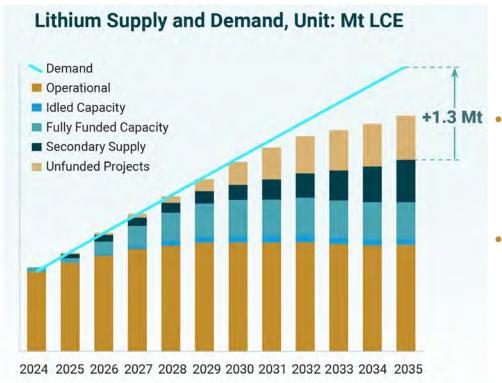


Lithium demand continues to grow strongly but prices will remain under pressure in the short term due to oversupply

A marginal surplus and built-up inventory levels are expected to continue to weigh on prices this year.

An additional 1.3 Mt will need to be funded to meet demand by 2035. Prices will need to rise to incentivize this.

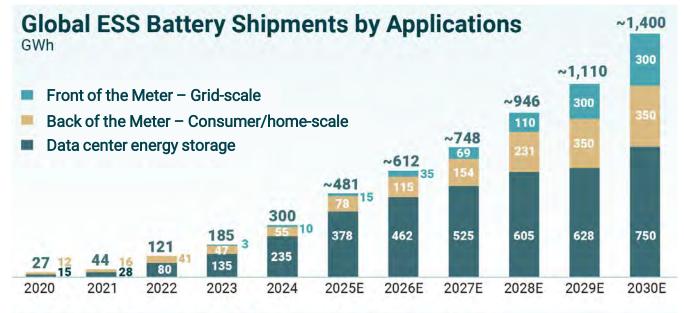




- In the short term, lithium prices are expected to remain under pressure due to oversupply
- Despite short-term oversupply, the market will require 1.3 million tonnes (Mt) of additional lithium supply to meet projected demand by 2035.
- Existing operational capacity and fully funded projects are insufficient to meet rising demand.
- Companies involved in lithium mining and refining need to secure funding and accelerate project development to capitalize on future supply shortages.

CATL IPO Prospectus - Projections on Growing Demand







- Massive energy storage expansion: Driven by electrification trends, grid stability needs, and sustainability goals.
- Diverse applications: The demand extends beyond traditional energy storage, impacting maritime, aviation, and industrial sectors.
- Long-term growth opportunities: Lithium-ion batteries are set to be a cornerstone technology for energy transition through 2050.

Battery Shipments in Emerging Applications GWh ~10,000 ~1,400 ~1,300 ~900 ~850 ~600 ~350 ~270 ~160 ~100 ~100 2030E 2040E 2050E 2030E 2040E 2050E 2030E 2040E 2050E 2030E 2040E 2050E Machinery Vessels Aircraft Others

Source: GGII Report

 Battery storage industry is on a trajectory of sustained expansion, with both traditional ESS and emerging applications driving unprecedented demand. This signals a strong investment outlook for lithium-ion technology and related supply chains.

Li-FT Power: Our Projects



YELLOWKNIFE PROJECT Northwest Territories, Canada

- Inferred MRE: 50.4Mt at 1.00% Li₂O
- Excellent transport infrastructure proximity to road and rail
- Met Results: 79% recoveries of high quality spodumene concentrate grading 5.83% Li₂O
- Excellent upside and potiential to increase resource base with additional drilling



QUEBEC GREENFIELDS Québec, Canada

- Largest land position in the James Bay region of Quebec (2,300 km²)
- 25 km long spodumene-in-till anomaly defined at Pontax – similar in magnitude to the Whabouchi area
- 5,000 m initial drill program on 3 targets to commence in April 2025

CALI PROJECT Northwest Territories, Canada

- Pegmatite dyke swarm over a 1.5 km by 1 km area
- 124 of 163 grab samples returned grades >1% Li₂O
- Road access within 6 km of the pegmatites
- Possible to get spodumene concentrate to rail in Fort Nelson

LIFT has a portfolio of hard rock lithium assets in Canada

Yellowknife - resource defined → economic studies

Quebec Greenfields – drill target definition → discovery drilling

Cali - initial drill test → resource definition

Li-FT People: Management





Francis MacDonald
CEO & Director

- Co-founded Kenorland Minerals, a North Americafocused project generator
- Prior to 2016, Mr. MacDonald worked with Newmont Mining







Alex Langer
President & Director

- Worked with Canaccord Genuity to fund over 100 private and publicly listed companies
- Former VP of Capital Markets at Millennial Lithium
- CEO & President of Sierra Madre Gold & Silver







Andrew Marshall
Chief Financial Officer

- Chartered Accountant & Chartered Financial Analyst
- Former CFO at First Mining Gold
- CFO at Pan Global Resources







April Hayward
Chief Sustainability Officer

- 25 years of experience in environment and sustainability
- Successfully navigated projects through the regulatory system to operating permits in the Northwest Territories
- Has held roles with the Ekati mine and Mountain Province Diamonds







David Smithson Senior Vice President, Geology

- Held the role of global gold specialist for Newmont Mining
- He is a co-founder of Tier One Silver, a silver-focused explorer in Peru





Li-FT People: Board





Paul Gruner
Director

- Former CEO for Det'on Cho Management LP
- Former CEO for Tahltan Nation Development Corporation
- CEO for Tłįcho Investment Corporation







lain Scarr Director

- Former Commercial Director & VP of Exploration for Rio Tinto's Industrial Minerals Division
- Former VP of Exploration for Millennial Lithium.
- Founder of IMEX Consultants

RioTinto

LITHIUM



Andree St-Germain
Director

- Former Investment Banker for Dundee Capital Markets
- Former CFO for Golden Queen Mining
- Former CFO of Integra Gold
- CFO of Integra Resources



Ken Scott Director

- Former partner at PricewaterhouseCoopers in Vancouver
- Has over 30 years of public company auditing experience
- CFO, Sierra Madre Gold & Silver



Eva Bellissimo Director

- Co-leads the Global Metals & Mining Group at McCarthy Tétrault LLP
- Named one of the Top 25 Most Influential Lawyers in Canada
- Over 20 years of experience dealing cross-border M&A transactions











Yellowknife - Infrastructure in an Established District



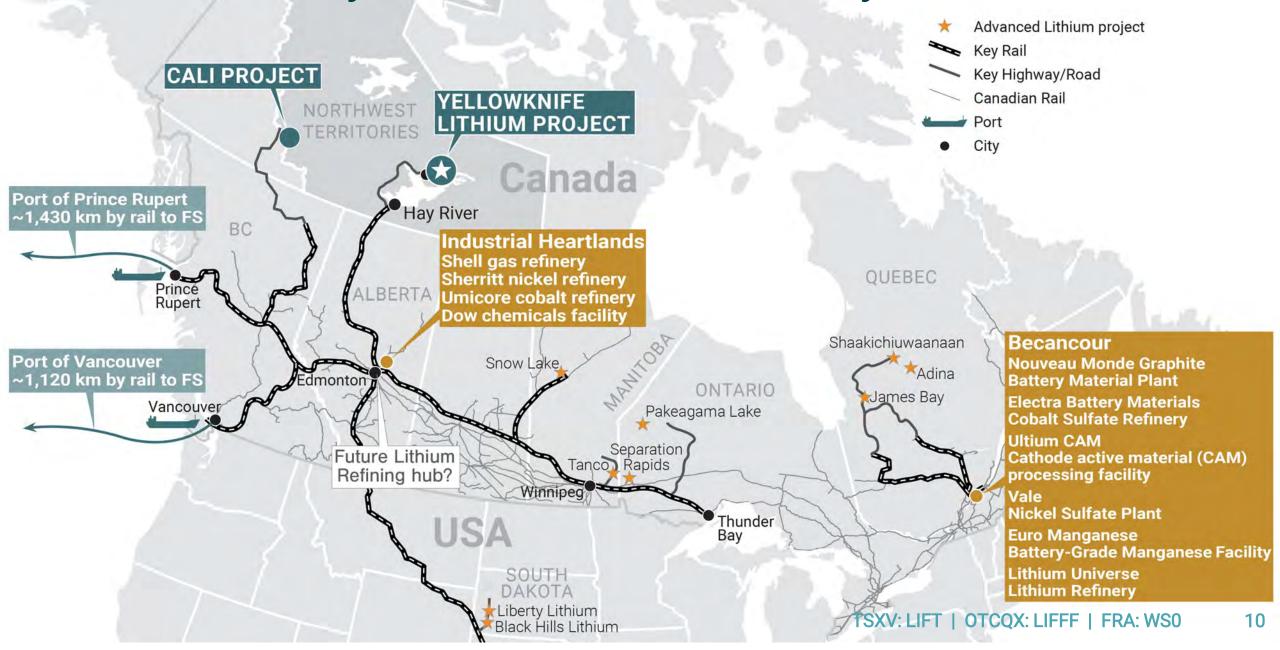
- The Yellowknife Lithium Project is accessible by road from the city of Yellowknife
- Spodumene concentrate can be shipped to rail at Hay River by road or by barge in summer







Canadian Railway Infrastructure - Ports easily accessible




Yellowknife Lithium Project – Visible from Space





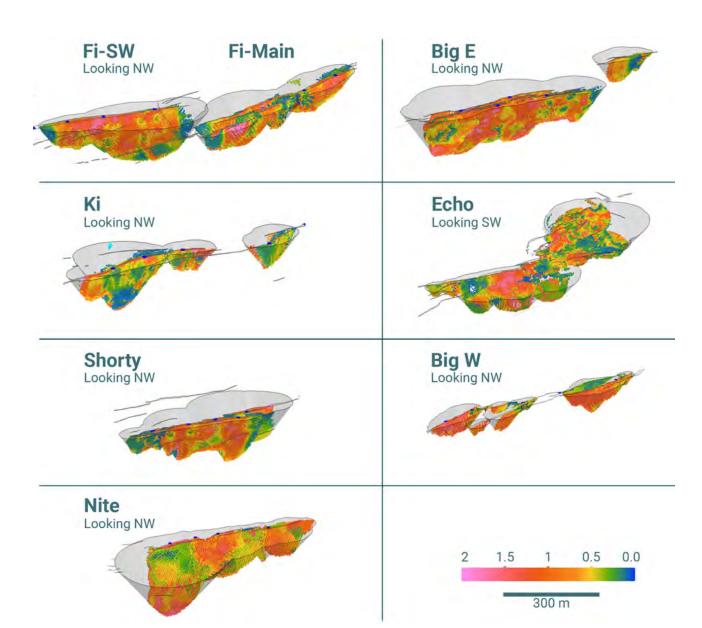
Abundant outcrop with almost complete exposure sets the Yellowknife Project apart

Size potential and lithium grades are readily apparent based on outcrop exposure



Yellowknife Lithium Project: Mineral Resource Estimate





Estimate includes 286 drill holes or 50,000 m of drilling

Includes 8 of the 13 pegmatites across Li-FT's land package, east of Yellowknife

- 50.4 Mt at 1.0% Li₂O of inferred resource category
- Six of the eight dykes remain open in spodumene mineralization, with significant mineral resource expansion potential
- Mineral Resource Estimate places the Yellowknife Lithium Project as the 10th largest spodumene project in the Americas

Pegmatite Deposit	Cut-off Grade (Li ₂ 0%)	Tonnes	Li ₂ O Grade (%)	LCE (t)*	Resource Classification
Big East	0.4	16,455,000	1.06	431,348	Inferred
Fi Main & Fi Sw	0.4	13,810,000	1.03	351,767	Inferred
Shorty	0.5	5,202,000	1.01	129,932	Inferred
Echo	0.5	6,249,000	0.94	145,266	Inferred
Ki	0.5	2,812,000	0.91	63,282	Inferred
Nite	0.5	4,583,000	0.85	96,337	Inferred
Big West	0.5	1,272,000	0.92	28,940	Inferred
		50,383,000	1.00	1,246,872	

Globally Significant Lithium Resource





Yellowknife Metallurgy



79% recoveries producing high-quality spodumene concentrate grading 5.83% Li2O

- Global average recovery across all deposits on a DMS + flotation circuit is 79.1%
 - Big East has a 60% recovery on DMS-only and total recovery of 87.4% with DMS + floatation circuit – excellent potential anchor to the hub and spoke processing model
- Potential to run a DMS-only process on four of the deposits (Big East, Echo, Nite, Big West)
- DMS allows for lower CAPEX and OPEX in earlier years, improving economics
- Low iron content ranging from 0.45% to 0.85% Fe₂O₃
- Low muscovite content ranging from 4.5% to 7.8%

Summary of Results

Sample	Flowsheet	Wt.	(Grade (%)	Recovery (%)		
Sample		(%)	Li	Li ₂ 0	Fe_2O_3	Li	Fe_2O_3
BigE		21.1	2.7	5.79	0.76	87.4	29.3
BigW	Two-stage	11.1	2.67	5.75	0.76	81.4	16.0
Nite	DMS +	22.4	2.69	5.78	0.74	89.3	28.7
Ki	Flotation	18.4	2.8	6.02	0.58	84.8	22.8
Echo		15.7	2.87	6.17	0.85	87.1	13.8
FiM	Single-stage	15.8	2.6	5.59	0.49	60.8	14.7
FiSW	DMS+	17.9	2.68	5.76	0.45	72.3	14.5
Hi	Flotation	16.7	2.69	5.77	0.46	70.1	14.6
				5.83		79.1	
Average	Spodumene C	oncentrate (
%)		5.83					
Average	Global Lithium	79.1					

Pilot-scale DMS test work results

DMS	Sample	DMS Products	Wt.	Grade (%)			Recovery (%)	
			(%)	Li	Li ₂ O	Fe ₂ O ₃	Li	Fe_2O_3
	BigE		14.9	2.7	5.81	0.71	59.9	17.8
Two-	BigW	Concentrate (Stage 2 Sinks)	7.8	2.71	5.83	0.75	57.4	11.9
Stage	Nite		15.4	2.71	5.83	0.77	60.4	27.4
DMS	Ki		10.8	2.86	6.15	0.62	49.9	18.1
	Echo		10.5	2.98	6.41	0.88	58.4	19.5
Single-	FiM	Pre-	72	0.88	1.9	0.53	93	80.9
Stage	FiSW	Concentrate (Fines + Stage 1 Sinks)	68.1	0.9	1.94	0.54	95.1	76.7
DMS	Hi		66.8	0.94	2.02	0.55	95.2	77.9

Peer Benchmarking – Initial Resource Estimates



<u> </u>				Reso	ource	Grade	
Project	Location	Operator	Strategic Investor	Maiden (Mt Li ₂ 0)	Current (Mt Li ₂ O)	Current (% Li ₂ 0)	
SKWN	Quebec	Patriot	▲ Albemarle	1.55	1.97	1.38%	1.55 <i>1.97</i>
Adina	Quebec	Winsome	-	0.66	0.90	1.15%	0.66 0.90
Yellowknife	Northwest Territories	Li-FT		0.51	0.51	1.00%	0.51
Whabouchi	Quebec	Nemaska		0.40	0.72	1.44%	0.40 0.72
Rose	Quebec	Critical Elements	-	0.35	0.30	0.91%	0.30 0.35
Galaxy	Quebec	Arcadium	-	0.28	1.43	1.30%	0.28 1.15
PAK	Ontario	Frontier	Mitsubishi Corporation	0.19	0.88	1.51%	0.19 0.88
Georgia Lake	Ontario	Rock Tech	-	0.14	0.13	0.90%	0.73 0.14
Snow Lake	Manitoba	Snow Lake	-	0.11	0.09	1.09%	009 0.02
Pontax	Quebec	Cygnus	-	0.11	0.11	1.04%	0.11 Ranked by initial resource estimate size
Donner	Manitoba	Grid	-	0.09	0.09	1.39%	0.09
Mavis Lake	Ontario	Critical Resources	-	0.09	0.09	1.07%	Li-FT Initial Resource (Mt Li ₂ 0)
Seymour Lake	Ontario	GT1		0.06	0.11	1.03%	0.06 0.11 Initial Resource (Mt Li ₂ O)
Root Lake	Ontario	GT1 Lithium America	es EcoPro	0.05	0.18	1.21%	0.05 0.18 Current Resource (Mt
Raleigh Lake	Ontario	International Lithium Lithi	um EcoPro	0.04	0.04	0.58%	0.04 Li ₂ O)
Jackpot	Ontario	Imagine		0.03	0.08	0.90%	0.03 0.08
Sirmac	Quebec	Vision	-	0.004	0.004	1.34%	0.004

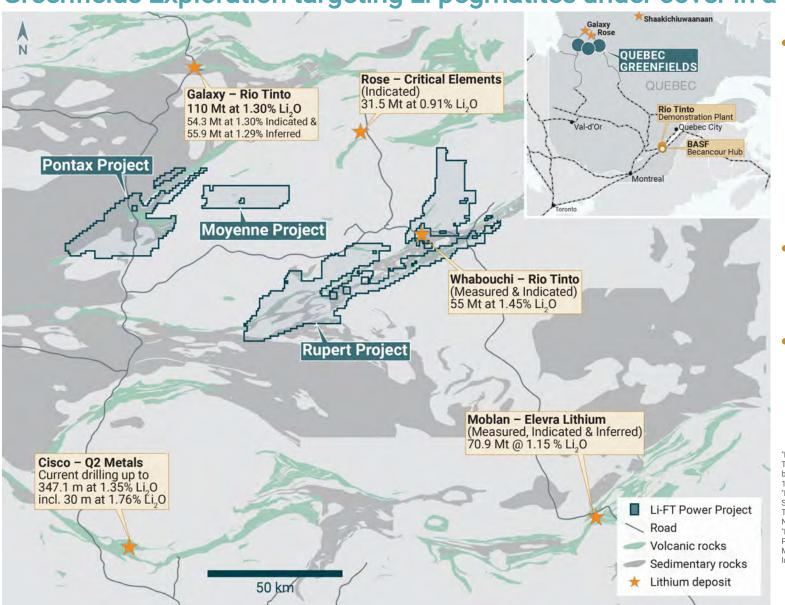
- 3rd largest initial resource for all spodumene projects in Canada
- Deposits grow over time projects with large initial resource estimates have delivered more resources on updates (e.g. Galaxy, SKWN, PAK)
- 6 of the 8 dykes that have been drilled are still open
- 5 additional dykes in the portfolio have not been drilled to date
- The Yellowknife Lithium
 Project has excellent potential
 to increase resource base with
 subsequent drilling

See Appendix A for references.

Quebec Greenfields



Greenfields Exploration targeting Li pegmatites under cover in a prospective district



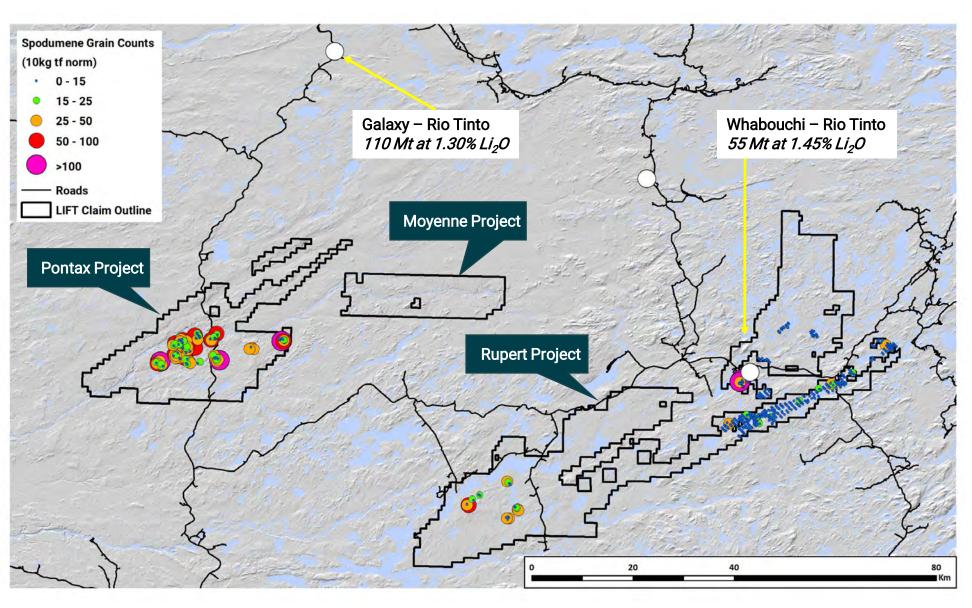
- Li-FT has 3 projects in James Bay, Quebec; total area of 2,282 km²
 - RUPERT
 - PONTAX
 - MOYENNE
- The Rupert Project surrounds the Whabouchi Li deposit and covers ~1,000 km² of similar geology
- The Pontax Project covers a similar geological setting that hosts the Galaxy Li deposit

*Mineral resource estimate from 43-101 technical report titled "NI 43-101 TECHNICAL REPORT FEASIBILITY STUDY ON THE WHABOUCHI LITHIUM MINE AND SHAWINIGAN ELECTROCHEMICAL PLANT" dated February 21, 2018, authored by Dupere et al. Resource quoted is within Table 1.4 - Whabouchi Deposit in Pit Mineral Resource Estimate: Measured 16,953,000 tons at 1.57% Li₂O, Indicated - 20,403,000 tons at 1.41% Li₂O (Cut-off grade of 0.30% Li₂O) "Mineral resource estimate from 43-101 technical report titled "ROSE LITHIUM TANTALUM PROJECT FEASIBILITY STUDY - NI 43-101 TECHNICAL REPORT" dated July 26, 2022, authored by Pelletier et al. Resource quoted is within Table 1.1 - Project Mineral Resource Estimate. Indicated - 31,500,000 tons at 0.91% Li₂O (Cut-off grade of \$31.40/t NSR for open pit, \$112.12/t NSR for underground

Mineral resource estimate from 43-101 technical report titled "Independent Technical Report for the James Bay Lithium Project, Québec, Canada" dated "February 5, 2018, authored by Bernier and Chartier. Resource quoted is within Table i: Mineral Resource Statement, James Bay Lithium Project, Québec, SRK Consulting (Canada) Inc., November 23, 2017. Indicated – 40,330,000 tonnes at 1.40% Li,0 (Cut-off grade of 0.62% Ll,0)

Spodumene grain counts in till

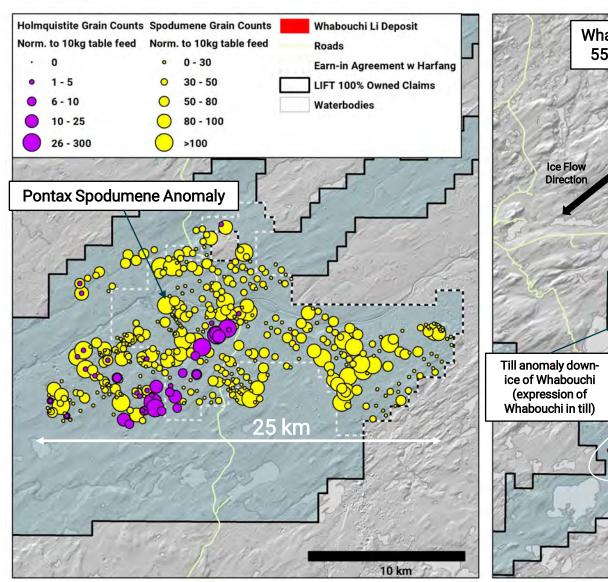


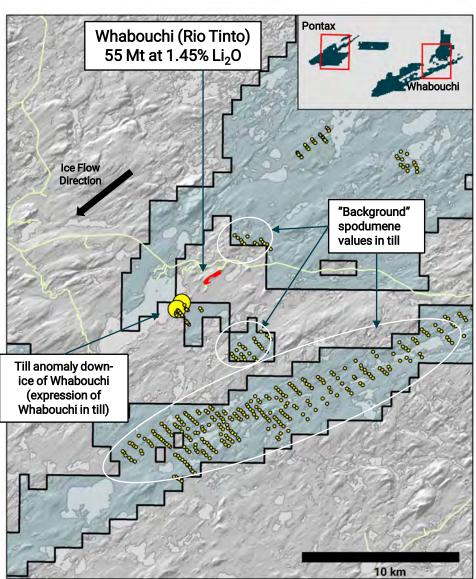


- 620 bulk till samples were collected and processed for spodumene grain counts in areas that had anomalism in the till geochemistry survey
- Samples were collected down-ice of Whabouchi (on LIFT's claim) and provide an orientation survey and signature of a known deposit
- Background for spodumene in Canadian tills is 0 grains – any grain counts are significant
- If there is spodumene in the till, there are spodumene pegmatites nearby
- The Pontax property has similar amounts of spodumene in the till as Whabouchi, but over a 25 km long area

Pontax – 25 km long spodumene anomaly (in till)



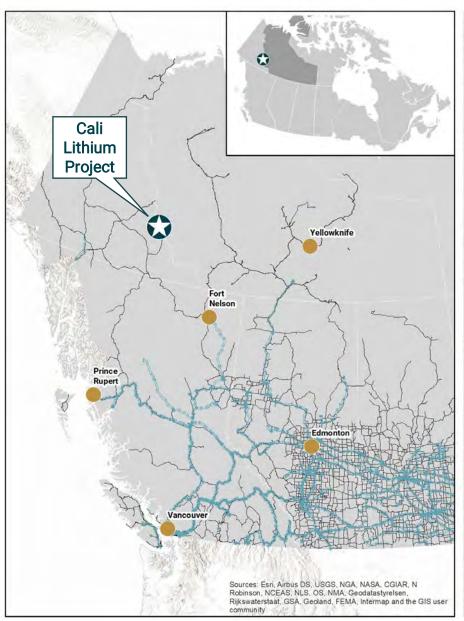


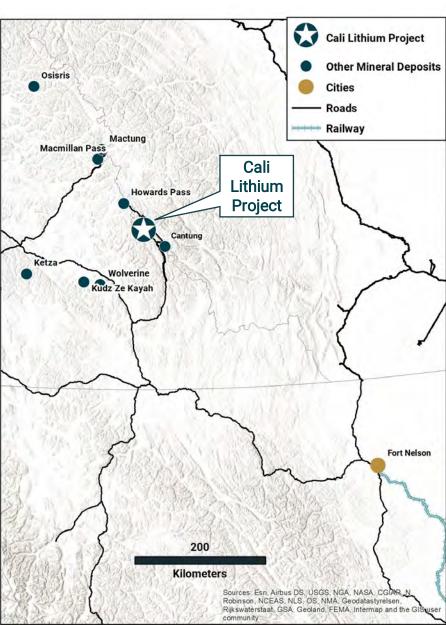


- 25 km long spodumene-in-till anomaly located within the Pontax Project
- The number of spodumene grains in till at Pontax is similar to the spodumene counts located down-ice of the Whabouchi lithium deposit
- The areal extent of the Pontax spodumene anomaly is much larger than Whabouchi
- 5,000 m drill program commencing in March focused on 3 sizable targets

Cali Lithium Project - Location



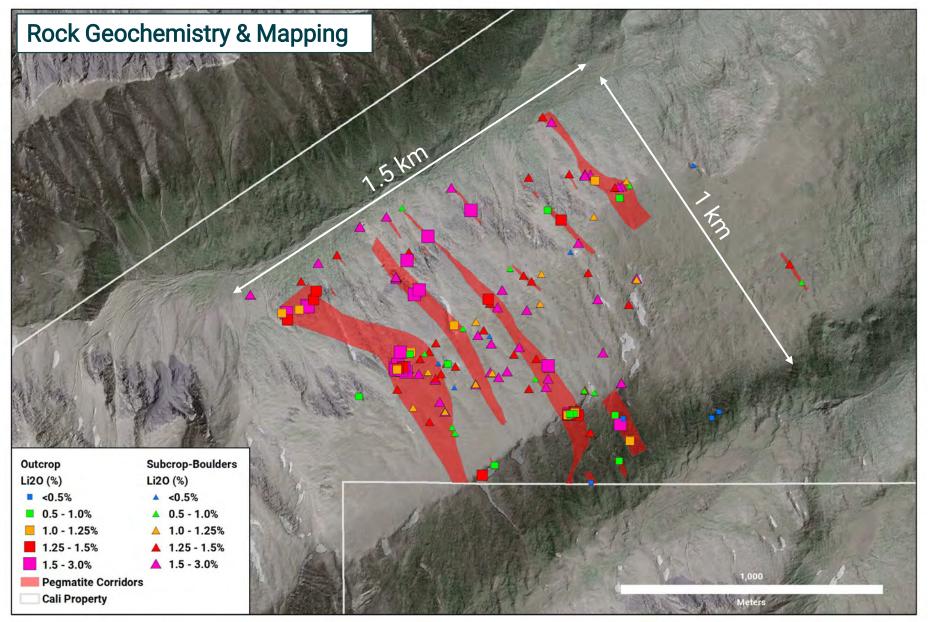




- The Cali Lithium Project is located on the border of the Northwest Territories and Yukon Territory
- 50 km to the north of the pastproducing Cantung mine
 - Cantung has an airstrip, laydown, and other infrastructure
- Howard's Pass Access Road touches the edge of Li-FT's claims and is 6 km from the deposit area
- ~850 km by road from Cali to rail in Fort Nelson
 - Possible to get spodumene concentrate to Prince Rupert or Edmonton (if a refinery was ever built there)

Cali – The heart of a spodumene pegmatite district



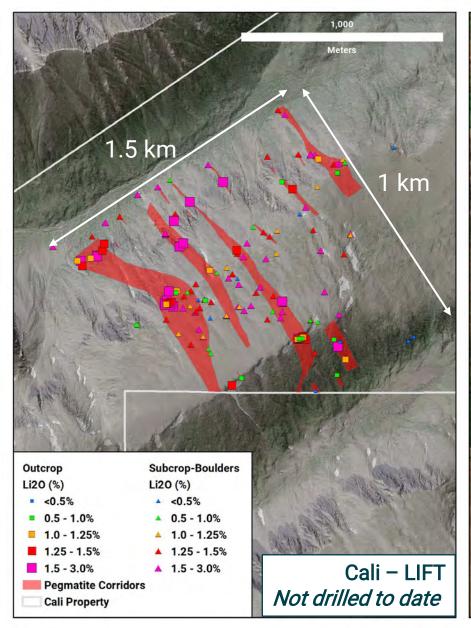


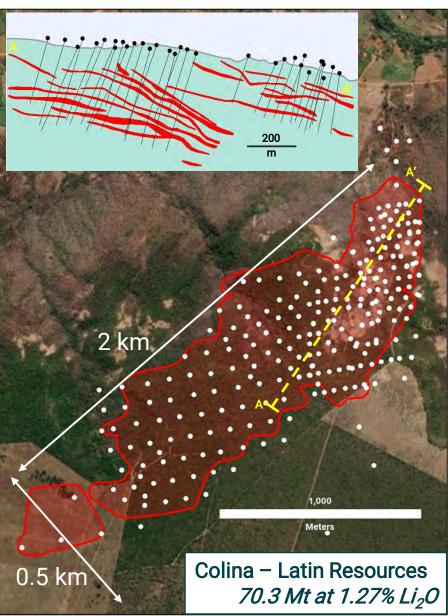
 Prospecting and mapping in summer of 2023 defined a number of spodumene pegmatite corridors/dyke swarms

- 1.5 km by 1 km area contains many individual dykes
 - Thicknesses observed were between 1 – 15 m
- High-grades observed in most dykes
 - 124 out of 163 grab samples returned grade of >1% Li₂O

Cali vs. Colina (Latin Resources)







Cali has a similar footprint to Latin Resources' Colina lithium deposit in Brazil

Similar geological setting –
 pegmatite dyke swarms with many
 narrow dykes

 Potential for Cali to have similar resource base at Colina

 Drilling needed to define the size and geometry of the pegmatite dyke swarms

ESG Highlights



Executive Oversight (Chief Sustainability Officer)
Strong, collaborative relationships with local
Indigenous communities.

- Established, effective engagement process.
- Key Exploration Agreement secured.
- Local and Indigenous employment & procurement prioritised.

Stable regulatory jurisdiction.

Baseline Environmental and Socioeconomic Data collection initiated June 2023.

In preparation for Environmental Assessment.

Archaeology crews survey the Yellowknife Lithium Project with members of local Indigenous communities in June 2023.







Yellowknife Lithium Project Employment (% Person Hours)



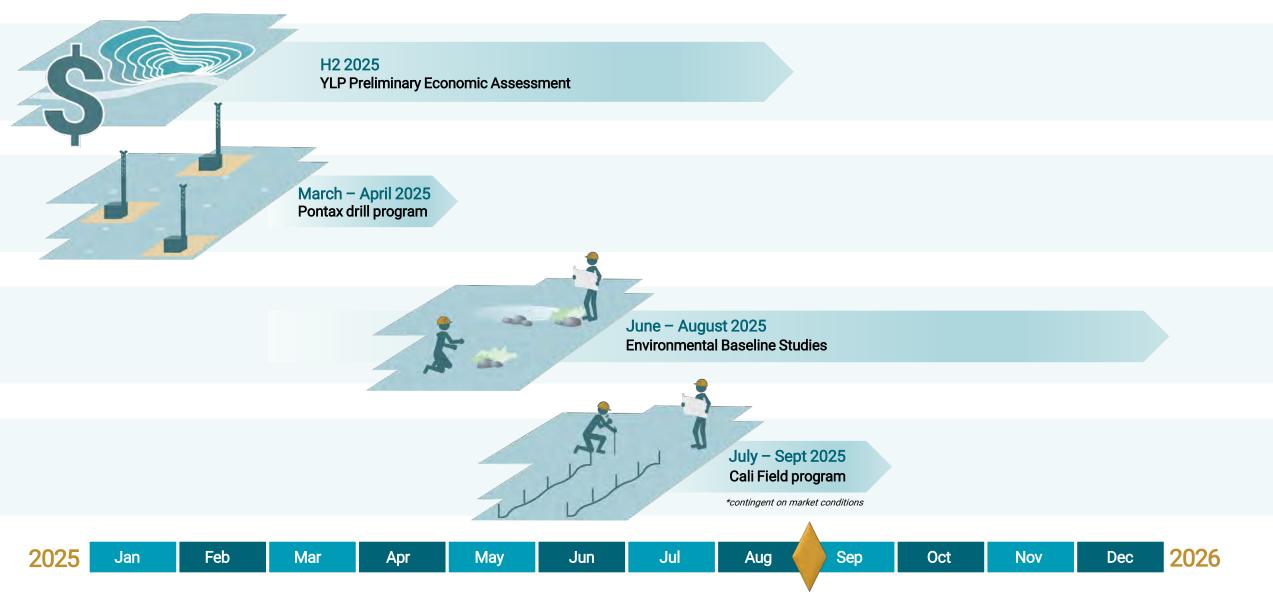
Procurement FY2024 YLP

\$11.5M Indigenous

\$16.3M Northern

Timeline & Catalysts





Share Structure



Capital Structure

As Of June 2nd, 2025

Issued and Outstanding	47,335,337
Options	1,599,500
DSUs	25,519
Fully Diluted	48,960,356
Market Capitalization (@\$1.50/sh)	\$71.0M
Cash (as of Q1 2025)	\$19.0M

Top Institutional Holders

600,000

Top Institutional Holders	Style
1. Commodity Capital AG	Growth
2. Extract Capital	Growth
3. Tribeca Investment Partners	Growth

Analyst Coverage



Katie Lachapelle, CPA

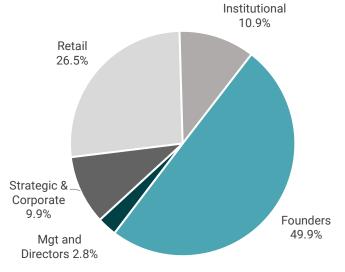
Brandon Gaspar

6

5

3

Shannon Gill



Average Volume 23,267 (3 month)

52 wk high \$4.33 52 wk low \$1.50







Top tier hardrock lithium deposit in North America

Well-funded to progress projects at bottom of the market

3 Excellent and supportive shareholder base

Massive upside with exploration/discovery drilling at Pontax

Head Office

1218 - 1030 West Georgia Street Vancouver, BC V6E 2Y3

Email: Investors@Li-FT.com

Francis MacDonald
CEO
Alex Langer
President
Daniel Gordon
Investor Relations Manager

Follow us:



@Li_FTPower



Li-FT Power

Appendix A - Footnotes for Peer Benchmarking Table



Patriot Battery Metals Inc.

"NI 43-101 Technical Report – Mineral Resource Estimate for the CV5 Pegmatite, Corvette Property" effective June 25, 2023; Todd McCracken, P.Geo, Ryan Cunningham, M.Eng., P.Eng, et al.; Inferred: 109.2 Mt at 1.42% Li₂O

"NI 43-101 Technical Report Preliminary Economic Assessment for the Shaakichiuwaanaan Project" effective August 21, 2024; Todd McCracken, P.Geo, Ryan Cunningham, M.Eng., P.Eng, et al.; Indicated: 80.1 Mt at 1.44% Li₂O, Inferred: 62.5 Mt at 1.31% Li₂O

Winsome Resources Limited

"Globally significant maiden Mineral Resource of 59Mt at 100% owned Adina Lithium Project" effective December 11, 2023; Inferred: 58.5 Mt at 1.12% Li₂O

"Adina Mineral Resource increases 33% to 78Mt at 1.15% Li_2O with 79% Indicated" effective May 28, 2024; Indicated: 61.4 Mt at 1.14% Li_2O , Inferred: 16.5 Mt at 1.19% Li_2O

Nemaska Lithium Inc.

"NI 43-101 Technical Report Mineral Resource Estimation Whabouchi Lithium Deposit Nemaska Exploration Inc." effective July 14, 2010; André Laferrière, M.Sc. P.Geo, et al.; Measured: 1.9 Mt at 1.60% Li₂O, Indicated: 7.9 Mt at 1.64% Li₂O, Inferred: 15.4 Mt at 1.57% Li₂O "Pre-Feasibility Study on the Whabouchi Mine Nemaska, Quebec" effective December 31, 2022; Jeffrey Cassoff, Daniel M. Gagnon, Marc-Antoine Laporte, et al.; Proven: 10.5 Mt at 1.40% Li₂O, Probable: 27.7 Mt at 1.28% Li₂O, Indicated (exclusive): 7.8 Mt at 1.61% Li₂O, Inferred: 8.3 Mt at 1.31% Li₂O

Critical Elements Lithium Corporation

"The Rose deposit is one of the largest resources of "conflict free" Tantalum, with a new indicated resource of 26,500,000 tonnes at 1.30% Li₂O eq or 0.98% Li₂O, 163 ppm Ta205" effective July 27, 2011; Indicated: 26.5 Mt at 0.98% Li₂O, Inferred: 10.7 Mt at 0.86% Li₂O "Critical Elements Lithium Announces New Positive Feasibility Study for the Rose Lithium Project Generating an After-Tax NPV8% of US\$2.2B and an After-Tax IRR of 65.7%" effective August 1, 2023; Probable: 26.3 Mt at 0.87% Li₂O, Indicated: 30.6 Mt at 0.93% Li₂O, Inferred: 2.4 Mt at 0.78% Li₂O

Arcadium Lithium plc

"Mineral Resource Evaluation James Bay Lithium Project, James Bay, Quebec, Canada" effective November 18, 2010; Sébastien Bernier, P.Geo, et al.; Indicated: 11.8 Mt at 1.30% Li₂O, Inferred: 10.5 Mt at 1.20% Li₂O

"SEC Technical Report Summary Allkem Limited James Bay Lithium Project" effective June 30, 2023; SLR Consulting (Canada) Ltd., Wave International Pty Ltd., WSP Canada Inc., et al.; Probable: 37.3 Mt at 1.27% Li₂O, Indicated: 54.3 Mt at 1.30% Li₂O, Inferred: 55.9 Mt 1.29% Li₂O

Frontier Lithium Inc.

"Frontier Lithium expands its PAK Lithium project with Maiden Resource Estimate for the Spark Pegmatite including 3.2 MT in indicated and 12.2 MT in the inferred categories" effective February 4, 2020; Indicated: 3.2 Mt at 1.59% Li₂O, Inferred: 12.2 Mt at 1.36% Li₂O "Frontier Lithium Inc. Announces Expansion of Spark Deposit - 18.8 Mt in Indicated and 29.7 Mt in Inferred Categories" effective February 28, 2023; Indicated: 18.8 Mt at 1.52% Li₂O, Inferred: 29.7 Mt at 1.34% Li₂O

"NI 43-101 Technical Report Pre-Feasibility Study for the PAK Project" effective May 31, 2023; Todd McCracken, P.Geo, Bahareh Asi, P.Eng., Joanne Robinson, P.Eng., et al.; Measured: 1.3 Mt at 2.14% Li20, Indicated: 5.9 Mt at 1.81% Li20, Inferred: 2.8 Mt at 2.22% Li20

Rock Tech Lithium Inc.

"Preliminary Economic Assessment for an Integrated Lithium Hydroxide Operation from the Georgia Lake Lithium Project, Northwest Ontario, Canada"; effective March 15, 2021; Ryan James Hanrahan, BEng (Hons), Chris Larder, FAusIMM, Karl Stephan Peters, EurGeol 787, et al.; Measured: 2.3 Mt at 1.04% Li₂O, Indicated: 4.3 Mt at 0.99% Li₂O, Inferred: 6.7 Mt at 1.16% Li₂O

"Rock Tech Lithium completes Pre-Feasibility Study for its Georgia Lake Project" effective <u>July 31</u>, 22; Indicated: 10.6 Mt at 0.88% Li₂0, Inferred: 4.2 Mt at 1.00% Li₂0

Snow Lake Resources Ltd.

"Nova Minerals - Quarterly Activities Report – 30 June 2021" effective June 3, 2021; Indicated: 9.0 Mt at 1.00% Li₂0, Inferred: 2.0 Mt at 0.98% Li₂0

"Snow Lake Announces Completion and Release of S-K 1300 Technical Report Summary of Initial Assessment of the Snow Lake Lithium Project" effective August 10, 2023; Measured: 0.7 Mt at 1.13% Li₂O, Indicated: 6.6 Mt at 1.10% Li₂O, Inferred: 1.0 Mt at 0.99% Li₂O

Cygnus Metals Limited

"Maiden Resource of 10.1Mt at 1.04% Li₂0 with mineralisation open in all directions" effective August 14, 2023; Inferred: 10.1 Mt at 1.04% Li₂0

Grid Metals Corp.

"Grid Metals Announces Maiden Mineral Resource at Donner Lake Lithium Property; Lease Agreement Signed for True North Mill Provides Additional Flexibility for Future Lithium Production" effective June 27, 2023; Inferred: 6.8 Mt at 1.39% Li₂O

Critical Resources Limited

"8.0 Mt at 1.07% Li₂O Maiden Mineral Resource at Mavis Lake" effective May 5, 2023; Inferred: 8.0 Mt at 1.07% Li₂O

Green Technology Metals Limited

"Substantial Increase in Mineral Resources at Seymour Lake" effective March 6, 2019; Indicated: 2.1 Mt at 1.29% Li₂0, Inferred: 2.7 Mt at 1.24% Li₀0

"Seymour Resource Confidence Increased Ahead of Preliminary Economic Assessment" effective November 17, 2023; Indicated: 6.1 Mt at 1.25% Li₂O, Inferred: 4.1 Mt at 0.70% Li₂O

Green Technology Metals Limited

"GT1 Mineral Resources Increased to 14.4Mt" effective April 19, 2023; Inferred: 4.5 Mt at 1.01% Li₂O

"Significant Resource and Confidence Level Increase at Root, Global Resource Inventory now at 24.5Mt" effective October 17, 2023; Indicated: 9.4 Mt at 1.30% Li₂O; Inferred: 5.2 Mt at 1.03% Li₂O

International Lithium Corp.

"International Lithium Announces Maiden Mineral Resource Estimate at the Raleigh Lake Lithium Project, Ontario, Canada" effective February 16, 2023; Measured: 0.08 Mt at 0.83% Li₂O, Indicated: 2.2 Mt at 0.64% Li₂O, Inferred: 3.9 Mt 0.58% Li₂O

Imagine Lithium Inc.

"Infinite Ore Adds To Historical Resources on Jackpot Lithium Project" effective January 27, 2021; Inferred: 2.8 Mt at 1.17% Li₂O "Imagine Lithium Releases Initial Mineral Resource at Jackpot Property - Announces 3.1 Mt at 0.85% Li₂O Indicated and 5.3 Mt at 0.91% Li₂O Inferred Mineral Resources" effective September 3, 2024; Indicated: 3.1 Mt at 0.85% Li₂O, Inferred: 5.3 Mt at 0.91% Li₂O

Vision Lithium Inc.

"Vision Lithium PEA On Sirmac Boasts A Pre-Tax 83.9% IRR, C\$183m Pre-Tax NPV_{5%} And Less Than One Year Payback" effective January 23, 2023; Measured: 0.2 Mt at $1.38\% \text{ Li}_2\text{O}$, Indicated: 0.1 Mt at $1.39\% \text{ Li}_2\text{O}$, Inferred: 0.05 Mt at $1.05\% \text{ Li}_2\text{O}$